Traffic, Asthma, and Lung Development Living Near Busy Roads: What do the health studies tell us?



GETA Meeting March 3, 2009 Janice Kim, MD, MPH California Department of Public Health janice.kim@cdph.ca.gov

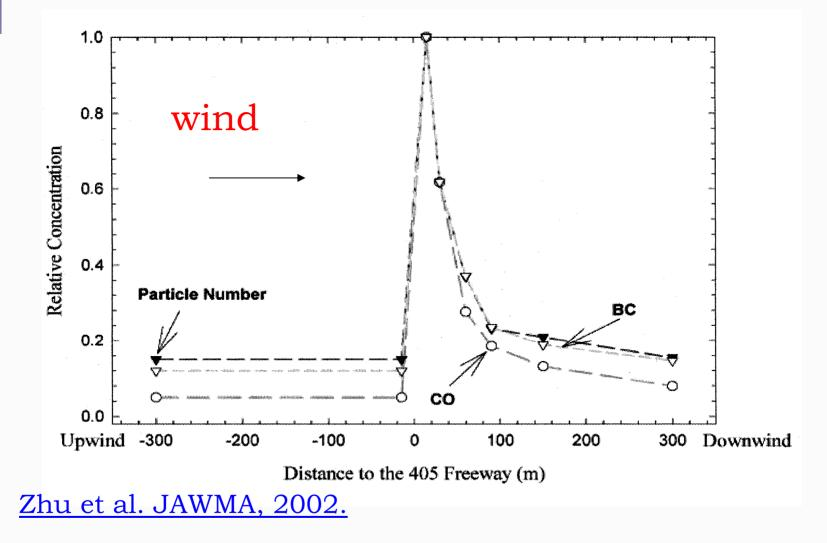
Overview

- Introduction- traffic related pollution
- East Bay Children's Respiratory Health Study an example
- Other Studies on Health Effects of Living Near Busy Roads
- Policy Implications

Background

- Air pollution affects health
 - respiratory, cardiovascular, cancer, birth
 - regional air monitors often used to estimate exposures
- Traffic-related emissions-major source of air pollution in urban area
 - Contains many pollutants: (gases eg. NO2, ultrafine diesel particles, other toxic air contaminants e.g. acrolein, formaldehyde, benzene, 1,3 butadiene)
 - Includes: respiratory irritants, carcinogens
 - Laboratory studies: diesel gases and oxidant gases enhance IgE response

Traffic-related pollution: higher near and downwind of busy roads

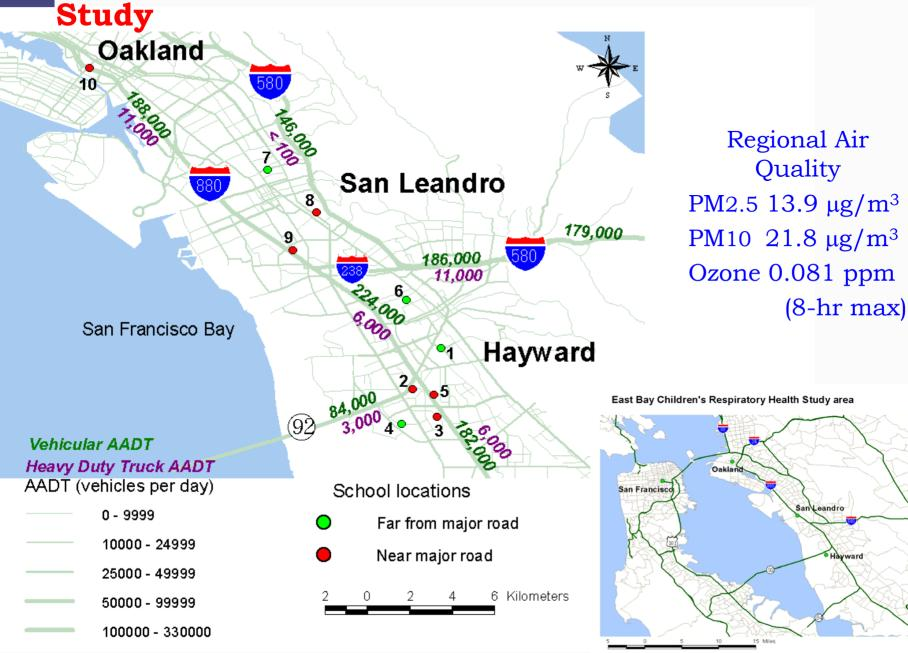


Respiratory Health & Proximity to Traffic

- Over 40 epidemiological studies-many in children many in Europe but also US ?? Applicable in CA
- Measures of traffic exposure
 - Self report
 - Distance to/traffic counts nearby road
 - Spatial model/measured pollutants
- Some health outcomes associated with traffic exposure
 - Increased respiratory symptoms (wheezing, cough)
 - Increased hospital admissions for asthma
 - Decreases in lung function

East Bay Children's Respiratory Health Study – an example

OEHHA: East Bay Children's Respiratory Health



East Bay Children's Respiratory Health Study: Part 1 Kim et al., Am J Resp Crit Care Med 2004,170:520-526

1111 children in Alameda County:

- 10 elementary schools varying distance from freeway. Health questionnaire, monitored neighborhood levels of traffic pollutants at school- fall & spring
- Multivariate logistic regression analysis
- In an area with good regional air quality:
 - Levels of traffic pollutants up to 1.5 to 2x higher at locations near & downwind of freeway.
 - Children from schools/neighborhoods with 1 levels of traffic pollutants have an 1 risk of bronchitis and current asthma

East Bay Children's Respiratory Health Study – part 2

- Previous study used group level estimates of exposure based on neighborhood (school) levels of traffic pollutants
- Followup study
 - Same study population
 - Estimates traffic exposures on individual level based on traffic near residence
 - Evaluates associations between HOME exposures to nearby traffic and asthma symptoms in the last year

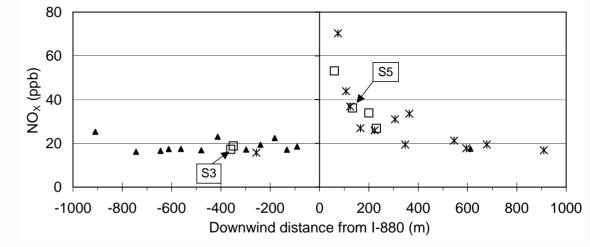
Methods: Estimates of traffic exposure

- Development of Metrics:
 - Geo-coded home address
 - Circular buffer radius
 - Tried different Traffic Metrics
 - Highest daily traffic w/in 150 m
 - Traffic on closest road w/in 150 m
 - Traffic density w/in 150 m
 - Distance to major road
- For a subset of locations, determined how well metric correlated with measured levels.

Traffic exposures: measured vs estimated

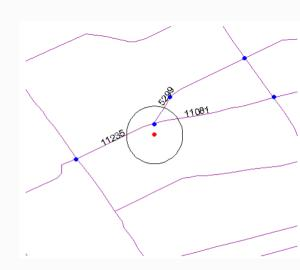
- Traffic pollutants (NOx, NO2) at 52 outdoor sites (10 schools, 42 locations in 3 neighborhoods)
- Found increased levels of traffic pollutants near & downwind of freeway
- Confirmed computer-generated traffic metrics correlated

B Singer et al. Atmos Environ 2004; 38:393-403



Methods: Estimates of traffic exposures (continued)

- Developed land use regression model of NO2 to estimate residential outdoor NO2
 - model variables evaluated included:
 - traffic density within given radius
 - wind direction
 - land use indicator
 - urban impervious factor



Methods: (continued)

- Health outcome
 - Current asthma (history of doctor's diagnosed asthma and asthma symptoms within last 12 months based on health questionnaire)
- Health analysis: mult-variate logistic regression
- Examine associations between residential traffic and current asthma
 - Model covariates evaluated included risk factors previously identified
 such as: (e.g., famiily history of asthma, demographics, early childhood factors, health insurance status and home environmental factors e.g. smoking in home, mold, pets, etc)

Results:

- Higher rates of asthma symptoms with increasing residential traffic:
 - Odds of asthma symptoms (highest 20% vs lowest 20%) adjusted for family hx, home environmental factors, demographics)

ORadj : 2.3 (95% CI 1.0, 5.4)

- Highest risks among those living < 75 m of freeway
- Modeled residential NO2 also associated with increased asthma

East Bay Kids Summary

- In a region with good AQ, neighborhood level traffic associated with resp symptoms
- Residential traffic associated with increased risk of current asthma
- Risk greatest for those living within 75 m of a freeway
 - Kim et al. ARJCCM 2004
 - Kim et al. Env Health Perspect 2008



The Team

OEHHA/Cal EPA Janice Kim Karen Huen Sara Adams **Brian Malig** Bart Ostro CA Dept of Public Health (EHIB) **Abby Hoats** Svetlana Smorodinsky **Michael Lipsett** Lawrence Berkeley National Lab Al Hodgson **Brett Singer Tosh Hotchi**

East Bay Kids Partners 3 school districts 10 schools 64 teachers parents & kids

Funding US EPA Region IX CA Air Resources Board





Other CA studies: proximity to traffic and asthma

- Increased doctor's visits for asthma among Medical Cal children San Diego County Among those with traffic flow >41,000 vehicles/day within 550 ft (160 m) buffer
 (P English et al. Env Health Perspect. 1999)
- Repeated respiratory hospitalizations in asthmatic children living within 300 m of a major road – Orange County (Chang et al. Occup Environ Med 2008:66 90-98)

USC Children's Health Study



Other CA studies: proximity to traffic and asthma: USC Children's Health Study

- Gauderman et al., Epidemiology, 2005
 - Subset of children (n= 208) from12 communities
 - Increased risk of asthma ever-diagnosed
 - among those closer to freeway
- McConnell et al., Env Health perspect 2006
 - New cohort 13 communities in So CA (n >5000
 - Increased risk of life-time & current asthma among those living within 75 m of a major road (freeway/highway/arterial) vs >300 m

Other CA studies: proximity to traffic and lung function

- USC Children's Health Study (Gauderman et al Lancet 2007))
 - Original cohort 12 communities in So CA
 - Followed lung function yearly for 8 years
 - Compared lung function growth at age 18
 - Previously those from communities with
 - Higher NO2, PM, acid vapor had higher percentage with deficits in lung function e.g. FEV1
 - This study- those within 500 m of freeway
 - Had larger deficits in FEV1 and MMEF

Respiratory Health & Proximity to Traffic – truck vs car

• Dutch study (N Janssen, B Bruekreef et al Env Health Perpect, 2003, 111:1212-1318)

Children (n=2083) from 24 schools located within 400 m of major roads with a range of car traffic and truck traffic. (Homes < 1km from major roads)

Resp symptoms, conjuctivitis, and allergy to pollens (skin test) were increased in communities near high *truck* traffic counts but not high car traffic counts

aOR (wheeze) 1.96 (0.88-4.38) truck traffic aOR (wheeze) 0.58 (0.27-1.15) car traffic

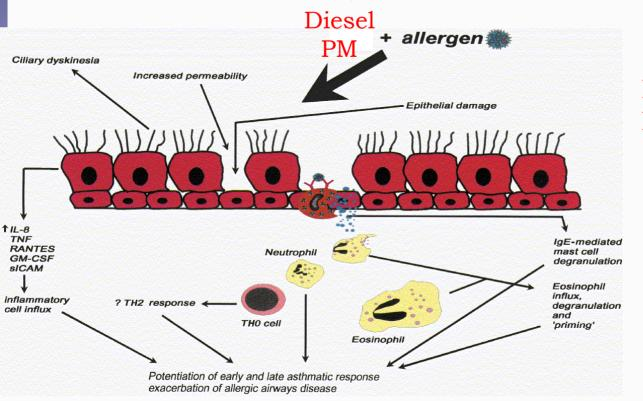
Residential proximity to Traffic & Other Adverse Health Impacts

- Newer studies finding links between residential proximity to traffic and
 - death due to heart or lung disease (Netherlands)
 - stroke (UK)
 - cancer (Sweden, Denmark, US)
 - premature births (Los Angeles, CA, Wilhelm & Ritz –

Respiratory effects of short term exposure to diesel traffic in asthmatics

- Randomized, crossover study of 60 mild to moderate asthmatic adults in London McCreanor et al. NEJM 2007
 - 2 hr walk along Oxford Street- diesel traffic only or 2 hr walk Hyde Park on a separate day
- Measured-traffic pollution exposures (ultrafine and NO2) and lung function and biomarkers of inflammation
- Outcomes after Oxford walks compared with Hyde Park walks
 - Oxford walks- higher traffic pollution
 - small but significant decreased FEV1 and FVC up to 22 h after exposure
 - increase in sputum myeloperoxidase

Proposed mechanism- role of traffic pollutants in enhance allergic response NO2 + NO2 +



Krishna & Holgate 1999

- NO2, DEP enhances recall IgE response in sensitized individuals
- DEP Induces an IgE response to new antigen

Traffic pollution genetics and asthma and lung development in children

- USC Children's health study
- TGF—beta 1 variants associated with lifetime asthma. Effect increased in those living within 500 m of freeway
- glutahione S-transferase (GST) and microsomal epoxide hydrolase (EPHX) increase susceptbility to development of asthma. Effects greatest among those <75 m from a major road
 Salam et al. AJRCCM 2007
 Salam et al. Thorax 2007
 Sandstrom and Kelley editorial Thorax 2009

California's Children: Proximity to Traffic

Children live & play near busy roads (photo, courtesy A Hricko, USC)



Schools are located near busy roads

High exposure in traffic & diesel school buses

California's Children: Proximity to Traffic & Environmental Justice

- CDHS study: RB Gunier et al. J Expo Anal Environ Epidemiol. 2003
 - In CA- children of low income & children of color 3X more likely to live in high-traffic density areas
- OEHHA study RS Green et al, Environ Health Perspect 2004
 - Proximity of CA public schools to busy roads
 - Schools located near busy roads have a disproportionate number of children economically disadvantaged and nonwhite

Proximity to traffic & health risks, information for policy makers

- OEHHA/DHS/ARB traffic fact sheets:
 - Air Pollution from Nearby Traffic and Children's Health: Information for Parents & Schools
 <u>http://www.oehha.ca.gov/public_info/public/kids/airkidshome.html</u>
- CA legislation enacted January 2004
 - SB 352 (Escutia) limits new school sites within 500 ft. (168 m) of a freeway
- Air Resources Board (ARB) efforts
 - focus on diesel emissions reduction
 - limit diesel idling near schools/residences

Proximity to traffic & health risks, information for policy makers (cont)

- Land use decisions often made by local government
 - ARB guidance document: Air Quality and Land Use Handbook: A Community Health Perspective." <u>www.arb.ca.gov/ch/landuse.htm</u>
 - San Francisco Board adopts air pollution hot spot rule November 2008
 - Requires developers to take into account traffic in CEQA
 - Requires mitigation (HVAC) if a traffic model of PM2.5 exceeds 0.2 mcg/m3 over ambient

Proximity to traffic & health: some unresolved issues

- Levels of traffic pollutants on some high traffic streets may equal levels near freeways – what constitutes a "busy road" –risks difficult to quantify
- Source control: traffic exhaust, a complex mixture
 - What pollutant (s) are causing health impacts
- Ongoing studies to evaluate role of ventillation filtration systems to reduce exposures

Thank You!